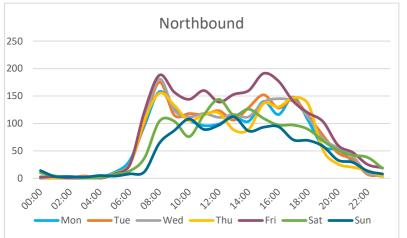
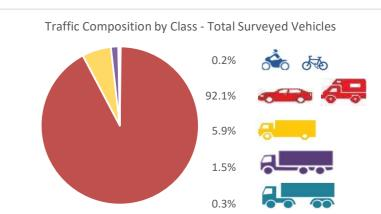
Client: Project: Site: Start Date: Speed Limit: Lat/Long: Wiltshire Council 4448-MID Batch 042 15 - Gloucester Road Monday 15 May 2023 30 51.58763, -2.10141

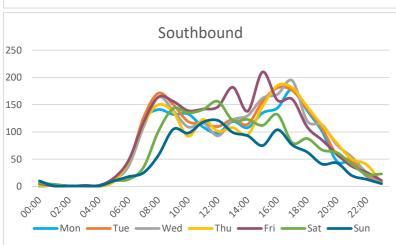


Direction	7-Day Average Speed	7-Day 85th %ile Speed 27.9	
Northbound	23.4		
Southbound	22.6	26.5	
Combined	23.0	27.2	

mph

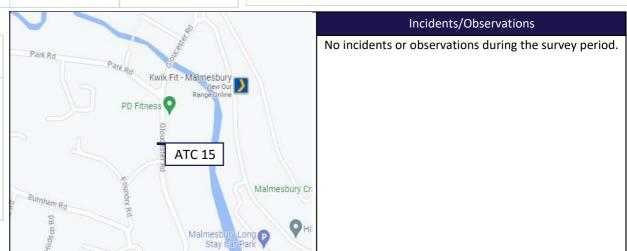
On a 7-day average					
6.4%	0.5%	0.0%			
3.2%	0.3%	0.0%			
4.7%	0.4%	0.0%			
of vehicles are travelling over posted speed limit (PSL)	of vehicles are traveling 10% +2 over PSL (35mph)	of vehicles are 15mph over PSL (45mph)			





Direction	Weekday Average Total Traffic	7-Day Average Traffic	Weekly Traffic Total
Northbound	1767	1638	11467
Southbound	1964	1805	12634
Combined	3731	3443	24101

mph



Data annotated with '*' denotes when a given time period has been affected by data loss. For a full breakdown of data loss please refer to Data Summary.

Tracsis will retain all personal data relating to this project, including all video images, for a period of 3 months after receipt of this report and all other data files for one year. If you would like a copy of the personal data or wish for us to retain for a longer period, please do not hesitate to contact us.